

Using Geographic Information System Technology With Linux

An ESRI® White Paper • June 2002

Copyright © 2002 ESRI All rights reserved. Printed in the United States of America.

The information contained in this document is the exclusive property of ESRI. This work is protected under United States copyright law and other international copyright treaties and conventions. No part of this work may be reproduced or transmitted in any form or by any means, electronic or mechanical, including photocopying and recording, or by any information storage or retrieval system, except as expressly permitted in writing by ESRI. All requests should be sent to Attention: Contracts Manager, ESRI, 380 New York Street, Redlands, CA 92373-8100, USA.

The information contained in this document is subject to change without notice.

U.S. GOVERNMENT RESTRICTED/LIMITED RIGHTS

Any software, documentation, and/or data delivered hereunder is subject to the terms of the License Agreement. In no event shall the U.S. Government acquire greater than RESTRICTED/LIMITED RIGHTS. At a minimum, use, duplication, or disclosure by the U.S. Government is subject to restrictions as set forth in FAR §52.227-14 Alternates I, II, and III (JUN 1987); FAR §52.227-19 (JUN 1987) and/or FAR §12.211/12.212 (Commercial Technical Data/Computer Software); and DFARS §252.227-7015 (NOV 1995) (Technical Data) and/or DFARS §227.7202 (Computer Software), as applicable. Contractor/Manufacturer is ESRI, 380 New York Street, Redlands, CA 92373-8100, USA.

@esri.com, 3D Analyst, ADF, AML, ARC/INFO, ArcAtlas, ArcCAD, ArcCatalog, ArcCOGO, ArcData, ArcDoc, ArcEdit, ArcEditor, ArcEurope, ArcExplorer, ArcExpress, ArcFM, ArcGIS, ArcGrid, ArcIMS, ArcInfo Librarian, ArcInfo, ArcInfo-Professional GIS, ArcInfo-The World's GIS, ArcLogistics, ArcMap, ArcNetwork, ArcNews, ArcObjects, ArcOpen, ArcPad, ArcPlot, ArcPress, ArcQuest, ArcReader, ArcScan, ArcScene, ArcSchool, ArcSDE, ArcSdl, ArcStorm, ArcSurvey, ArcTIN, ArcToolbox, ArcTools, ArcUSA, ArcUser, ArcView, ArcVoyager, ArcWatch, ArcWeb, ArcWorld, Atlas GIS, AtlasWare, Avenue, BusinessMAP, Database Integrator, DBI Kit, ESRI, ESRI-Team GIS, ESRI-The GIS People, FormEdit, Geographic Design System, Geography Matters, Geography Network, GIS by ESRI, GIS Day, GIS for Everyone, GISData Server, InsiteMAP, MapBeans, MapCafé, MapObjects, ModelBuilder, MOLE, NetEngine, PC ARC/INFO, PC ARCPLOT, PC ARCSHELL, PC DATA CONVERSION, PC STARTER KIT, PC TABLES, PC ARCEDIT, PC NETWORK, PC OVERLAY, Rent-a-Tech, RouteMAP, SDE, SML, Spatial Database Engine, StreetEditor, StreetMap, TABLES, the ARC/INFO logo, the ArcAtlas logo, the ArcCAD logo, the ArcCAD WorkBench logo, the ArcCOGO logo, the ArcData logo, the ArcData Online logo, the ArcEdit logo, the ArcEurope logo, the ArcExplorer logo, the ArcExpress logo, the ArcFM logo, the ArcFM Viewer logo, the ArcGIS logo, the ArcGrid logo, the ArcIMS logo, the ArcInfo logo, the ArcLogistics Route logo, the ArcNetwork logo, the ArcPad logo, the ArcPlot logo, the ArcPress for ArcView logo, the ArcPress logo, the ArcScan logo, the ArcScene logo, the ArcSDE CAD Client logo, the ArcSDE logo, the ArcStorm logo, the ArcTIN logo, the ArcTools logo, the ArcUSA logo, the ArcView 3D Analyst logo, the ArcView Business Analyst logo, the ArcView Data Publisher logo, the ArcView GIS logo, the ArcView Image Analysis logo, the ArcView Internet Map Server logo, the ArcView logo, the ArcView Network Analyst logo, the ArcView Spatial Analyst logo, the ArcView StreetMap 2000 logo, the ArcView StreetMap logo, the ArcView Tracking Analyst logo, the ArcWorld logo, the Atlas GIS logo, the Avenue logo, the BusinessMAP logo, the Data Automation Kit logo, the Digital Chart of the World logo, the ESRI Data logo, the ESRI globe logo, the ESRI Press logo, the Geography Network logo, the MapCafé logo, the MapObjects Internet Map Server logo, the MapObjects logo, the MOLE logo, the NetEngine logo, the PC ARC/INFO logo, the Production Line Tool Set logo, the RouteMAP IMS logo, the RouteMAP logo, the SDE logo, The World's Leading Desktop GIS, Water Writes, www.esri.com, www.geographynetwork.com, www.gisday.com, and Your Personal Geographic Information System are trademarks, registered trademarks, or service marks of ESRI in the United States, the European Community, or certain other jurisdictions.

Other companies and products mentioned herein are trademarks or registered trademarks of their respective trademark owners.

Using Geographic Information System Technology With Linux

An ESRI White Paper

Contents

Page

Introduction	1
ESRI UNIX Support	1
ESRI Linux Support	2
ArcSDE 8.2: The Geodatabase	2
ArcSDE 8 Capabilities	2
System Requirements for ArcSDE 8.2 Under Linux	3
ArcIMS: Web Mapping and More	3
ArcIMS Capabilities	3
Metadata Capability	4
Java Capability	4
System Requirements for ArcIMS 4 Under Linux	5
MapObjects—Java Standard Edition: Clientside Tools	5
Key Features of MapObjects—Java Standard Edition	6
System Requirements for MapObjects—Java	
Standard Edition	6
ArcExplorer: Free Geodata Viewer	6
ArcObjects: Developer Solutions	7
MainWin Technology	8
ArcObjects for UNIX: Summary	9
-	

Using Geographic Information System Technology With Linux

Introduction Building on a long history of cross-platform support including UNIX releases of industry-leading geographic information system (GIS) technology, ESRI is currently releasing components of its ArcGIS[™] product line for Linux users. This white paper explains what components ESRI is making available in the Linux environment, provides a brief description of these components, and provides additional information about the technology used to accomplish the port to Linux.

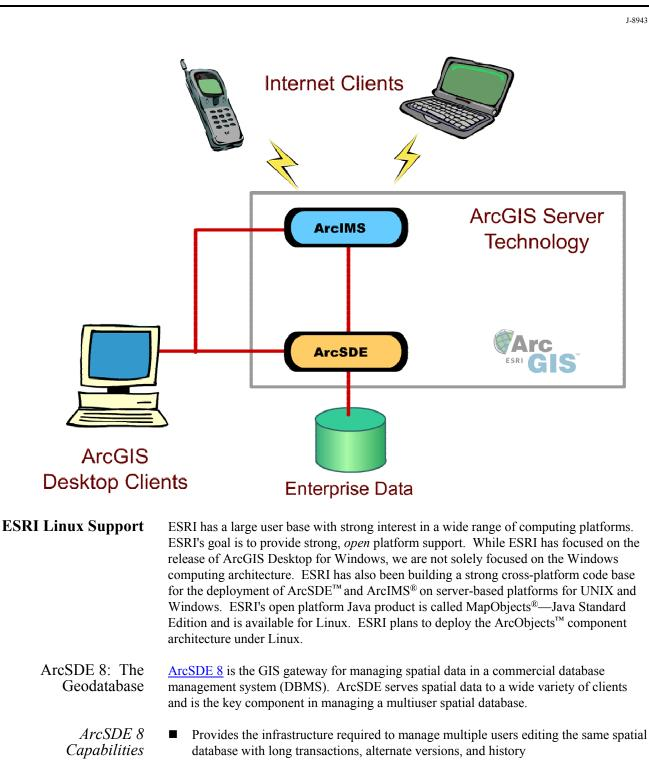
ESRI UNIX Support UNIX is not a new platform for ESRI; in fact, it has been a primary platform for ESRI software users for many years. ESRI released its first UNIX product in the early 1980s, when ArcInfo[™] was originally ported from the Prime minicomputer environment to UNIX.

Over the years, in response to both user needs and changes in the marketplace, ESRI has supported a number of different "flavors" of UNIX including

- Red Hat Linux—Intel
- Sun Solaris
- HP-UX
- IBM AIX
- Compaq TRU64
- Silicon Graphics IRIX

Our goal is to deliver ESRI[®] products on multiple platforms. ESRI's software products will be supported on the set of computing platforms that are most appropriate for each (i.e., high-end desktops, servers, and devices).

- ArcGIS Desktop applications: primarily Windows, with some UNIX support
- ArcGIS servers: Windows and UNIX support
- ArcGIS clients: HTML (browsers), Java applications, Pocket PC (Windows CE), and Windows platforms



Provides not only the business logic software for creating simple geometric data but also technology for supporting advanced GIS data types such as images, networks, J-8943

features with integrated topology and shared geometry, and associating these with rules, behavior, and other object properties

- Allows GIS data to be directly maintained in the format of "spatial types" supported by the DBMS vendors (building on their parallel efforts to develop spatial extensions)
- Integrates the spatial (geometric) search capability provided by the DBMS vendors within the ArcGIS client software applications



System Requirements for ArcSDE 8.2 Under Linux

Platform	Linux-Intel
Operating System	Red Hat 7.1 (Seawolf)
	Kernel 2.4.2-2 on an i686
DBMS	Oracle 9 <i>i</i> Enterprise Edition (32 bit)
Kernel/Version	Release 9.0.1.2.0
Disk Space Requirements	ArcSDE 57 MB
	Oracle 2.5 GB minimum

ArcIMS: Web Mapping and More

<u>ArcIMS</u> is ESRI's solution for distributing mapping and GIS data and services on the Web. It is a powerful, scalable, standards-based tool that lets you quickly design and manage Internet mapping services.

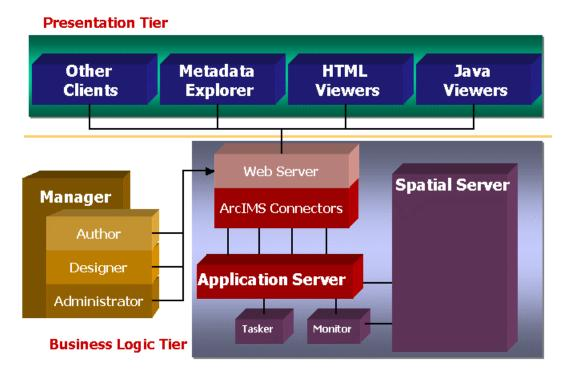
ArcIMS Capabilities ESRI ArcIMS is Internet Map Server (IMS) software for authoring, designing, publishing, and administering Internet mapping applications. ArcIMS allows Web clients, map servers, data servers, and the Web server to communicate with one another. ArcIMS is ESRI's solution for distributing mapping and GIS data and services on the Web. Key capabilities include the following:

- Ability to use and integrate data from multiple sources. ArcIMS provides support for a variety of data types and image formats.
- Wide range of GIS capabilities. ArcIMS lets you incorporate a variety of GIS capabilities into your Web site including image rendering, feature streaming, data extraction, geocoding, data querying, and much more.

	Highly scalable architecture. Specifically designed to grow with an organization, ArcIMS is a completely scalable solution for publishing GIS data, maps, and applications.	
	Standards-based communication. ArcIMS clients and servers communicate using ArcXML, which is a GIS extension to standard Extensible Markup Language (XML).	
	Support for a wide range of clients. ArcIMS allows you to select the client that best suits your needs from wireless appliances, such as cellular phones and personal digital assistants, to lightweight browser-based clients or a full-featured GIS desktop client.	
Metadata Capability	One of the most significant features included in ArcIMS 4 is the ability to create a central repository for publishing and browsing metadata over the Internet using ArcIMS in conjunction with ESRI's ArcSDE and ArcGIS Desktop. Metadata can easily be authored using the ArcGIS ArcCatalog [™] application, published to a metadata server, and then quickly searched by others. Along with ArcIMS software's metadata services, users also receive the Metadata Explorer, which is a JavaServer Pages (JSP) application that can be used to build a customized, browser-based means of searching for data.	
Java Capability	As part of ESRI's strategy of offering more GIS capabilities for the Java developer, ArcIMS now comes with a Java Connector, which allows developers to program Java clients and applications that use a set of JavaBeans. A new object model, JSP tag libraries based on the new object model, and a full range of samples are included.	
	ArcIMS 4 also includes new JSP-based administration tools along with the standard HTML-based tools for greater flexibility and cross-platform support.	

J-8943

ArcIMS Components



System Requirements for ArcIMS 4 Under	Operating System	Red Hat 7.1 (Seawolf) Kernel 2.4.2-2 on an i686
Linux	Web Servers	 Apache 1.3.20 (Tomcat 3.2.x and ServletExec for Apache servlet engines) IPlanet 6.0 (native servlet support) IBM HTTP 1.1.19 (WebSphere 4.0.2 servlet engine) WebLogic 6.1 (native servlet support) Oracle Application Server 9i (native servlet support)

MapObjects—Java Standard Edition: Clientside Tools

<u>MapObjects—Java Standard Edition</u> is a suite of more than 900 Java-based GIS and mapping developer components that can be used to build custom, cross-platform GIS applications or applets. Because it is pure Java, MapObjects—Java Standard Edition can be used with Linux, Windows, and a variety of UNIX operating systems.

MapObjects—Java Standard Edition includes prebuilt JavaBeans that are easily used in the integrated development environment of your choice such as Sun's Forte for Java or Borland's JBuilder software.

Key Features of MapObjects—Java Standard Edition

- The ability to combine multiple data sources (local and Internet or Intranet) to create customized maps
- Connectivity with ArcIMS (ESRI's GIS for the Internet)
- A wide range of GIS capabilities and compatibility with many data sources including industry-standard shapefiles, ArcSDE layers, and a variety of image formats such as BMP, TIFF, PNG, JPG, and GIF
- Ability to create feature layers from custom data sources

For more information, download <u>Geographic Information Systems for Java</u>—an ESRI white paper.

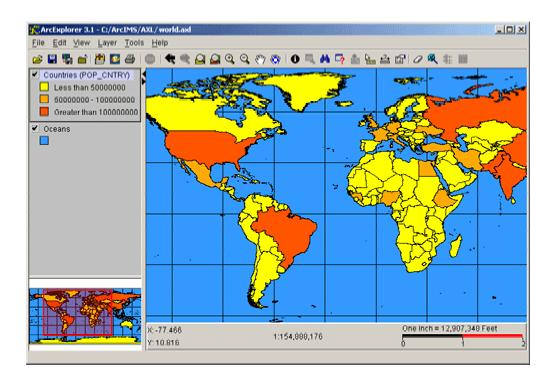
System Requirements for MapObjects—	Operating System	Red Hat 7.1 (Seawolf) Kernel 2.4.2-2 on an i686
Java Standard Edition		

ArcExplorer: Free Geodata Viewer <u>ArcExplorer[™] 4—Java Edition</u> is the newest version of ESRI's free GIS data viewer. Because it is built with Java, ArcExplorer 4 allows users to enjoy cross-platform support including compatibility with Linux, Windows, and a number of UNIX operating systems.

ArcExplorer is a lightweight GIS data viewer developed by ESRI. This freely available software offers an easy way to perform basic GIS functions. ArcExplorer is used for a variety of display, query, and data retrieval applications and supports a wide variety of standard data sources. It can be used on its own with local data sets or as a client to Internet data and map servers.

Among its many uses, ArcExplorer is an excellent vehicle for publishing your data. You can distribute the ArcExplorer setup and your data on CDs. You can then use the CD to install ArcExplorer on their machines and view your data easily and effectively. And best of all, ESRI does not charge any fees for you to distribute ArcExplorer with your data.

J-8943



ArcObjects: Developer Solutions

In the mid-1990s, ESRI made a strategic decision to develop an entirely new product line—now known as ArcGIS. ArcGIS is a scalable system of software for geographic data creation, management, integration, analysis, and dissemination for every organization from an individual to a globally distributed network of people.

In a future release, ArcObjects will be available as a Software Development Kit for several operating systems including Linux.

The software architecture for ArcGIS is based on the use of a common set of software components that can be deployed in desktop applications and servers (e.g., Internet Web Services) and embedded in custom, lightweight applications. These ArcObjects components are built using C++ and have the following characteristics:

- High performance
- Cross platform (Windows and UNIX)
- Multithreaded
- Scalable
- Extensible
- Customizable using industry-standard development tools (e.g., Visual Basic, .Net, Java, C++)

J-8943

ArcObjects components provide GIS services to developers. The services provided range from low-level functionality (such as geometry manipulation and data access) to high-level map display, query, printing, and so forth.

Developers can access the GIS services ArcObjects offers by using the Component Object Model (COM) application program interface (API) and supporting infrastructure. COM provides services, such as the Service Control Manager (SCM), which is in effect the COM run-time environment, and makes use of the registry, which holds a database of installed components. Developers interact with the SCM using a clearly defined API.



MainWin Technology

The COM component architecture is used to build these C++ objects. Microsoft Windows operating systems supply the COM infrastructure for their platforms, but UNIX does not; therefore, the COM API and supporting infrastructure are provided by Mainsoft's MainWin product. The MainWin run-time deployment ESRI uses in the UNIX port of ArcGIS Desktop functionality (ArcObjects) implements the COM API and provides the necessary infrastructure to allow COM components to execute on UNIX platforms.

J-8943

ArcObjects for UNIX: Summary The UNIX version of ArcObjects affirms ESRI's long-standing commitment to the UNIX community to provide them with robust, professional GIS tools comparable to the tools ESRI provides in the Windows environment. In summary

- ESRI has many years of experience in successfully porting and supporting crossplatform GIS tools applications.
- ESRI has a long history of supporting UNIX applications and is fully committed to supporting the UNIX version of ArcObjects.
- ESRI's UNIX version of ArcObjects is robust, offering capabilities and performance comparable to the Windows version.
- ESRI uses the MainWin software from Mainsoft because it is the best technology available for porting ArcObjects technology to work in the UNIX environment.
- MainWin development software is needed only if a developer wishes to extend the COM classes of ArcObjects or create new COM components.
- MainWin development software is not needed if a developer only wishes to create, use, and manage the COM classes of ArcObjects components.

Standard UNIX developer tools, such as Java and C++, can be used under Linux for customizing applications.



For more than 30 years ESRI has been helping people manage and analyze geographic information. ESRI offers a framework for implementing GIS technology in any organization with a seamless link from personal GIS on the desktop to enterprisewide GIS client/server and data management systems. ESRI GIS solutions are flexible and can be customized to meet the needs of our users. ESRI is a full-service GIS company, ready to help you begin, grow, and build success with GIS.

Corporate

ESRI 380 New York Street Redlands, California 92373-8100, USA Telephone: 909-793-2853 Fax: 909-793-5953

For more information on ESRI, call

1-800-447-9778

(1-800-GIS-XPRT)

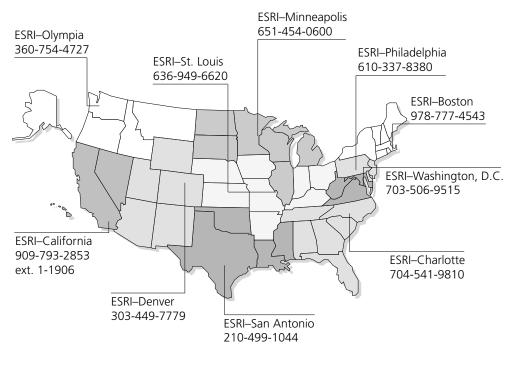
or contact an ESRI reseller near you.

Send e-mail inquiries to

info@esri.com

Visit ESRI's Web page at **www.esri.com**

Outside the United States, contact your local ESRI distributor. For the number of your distributor, call ESRI at 909-793-2853, ext. 1235, or visit our Web site at www.esri.com/international



Regional Offices

International Offices

Australia 613-9867-0447

olaium/Luxombourg

Belgium/Luxembourg 32-2-460-7480

> Bulgaria 359-2-964-0850

Canada 416-441-6035

France 33-1-46-23-6060

33-1-40-23-0000

Germany/Switzerland 49-8166-677-0 41-1-360-2460

> Hong Kong 852-2730-6883

Hungary 361-428-8040

India 91-11-620-3802

Indonesia/Malaysia 62-21-570-7685 603-7874-9930

Italy 39-06-406-96-1 Japan 81-3-3794-6681

Korea 82-2-571-3161

Netherlands 31-10-217-0700

Poland 48-22-825-9836

Portugal 351-2-1-781-6640

Romania 40-1-231-13-81 Singapore 65-742-8622

Spain 34-91-559-4375

Sweden 46-23-755-400

Thailand 66-2-678-0707

United Kingdom 44-1296-745-500

Venezuela 58-212-285-9394



Place ESRI business partner or distributor address here.