

Understanding Data Sovereignty & ArcGIS

Jeff Rummelsburg – Esri Privacy Engineer Michael Young – Esri CISO - Products



ESRI USER CONFERENCE 2024

Copyright © 2024 Esri All rights reserved

Agenda

- Issue at Hand
- Data Sovereignty & Residency Basics
- Meeting Data Sovereignty & Residency Demands
- Geospatial Infrastructure & Esri
- ArcGIS Implementation Patterns
- Resources & Compliance
- Conclusion

•Q & A



Issue at Hand



Limited Control & Clarity:

Customers want to know where their data is stored, and which entities have access to it.



Data mobility

New laws may impose restrictions on the movement of data between countries.



Transparency and Options

Customers want to ensure transparency about the location of their data and how Esri can provide in-country or regional offerings



Security & Compliance Risks:

Concerns about data security in specific regions and uncertainty about meeting regulations.



Cost & Performance Impacts:

Potential operational costs and slower application performance due to data residency requirements.

By the Numbers



70%

Growth of Data Residency Laws



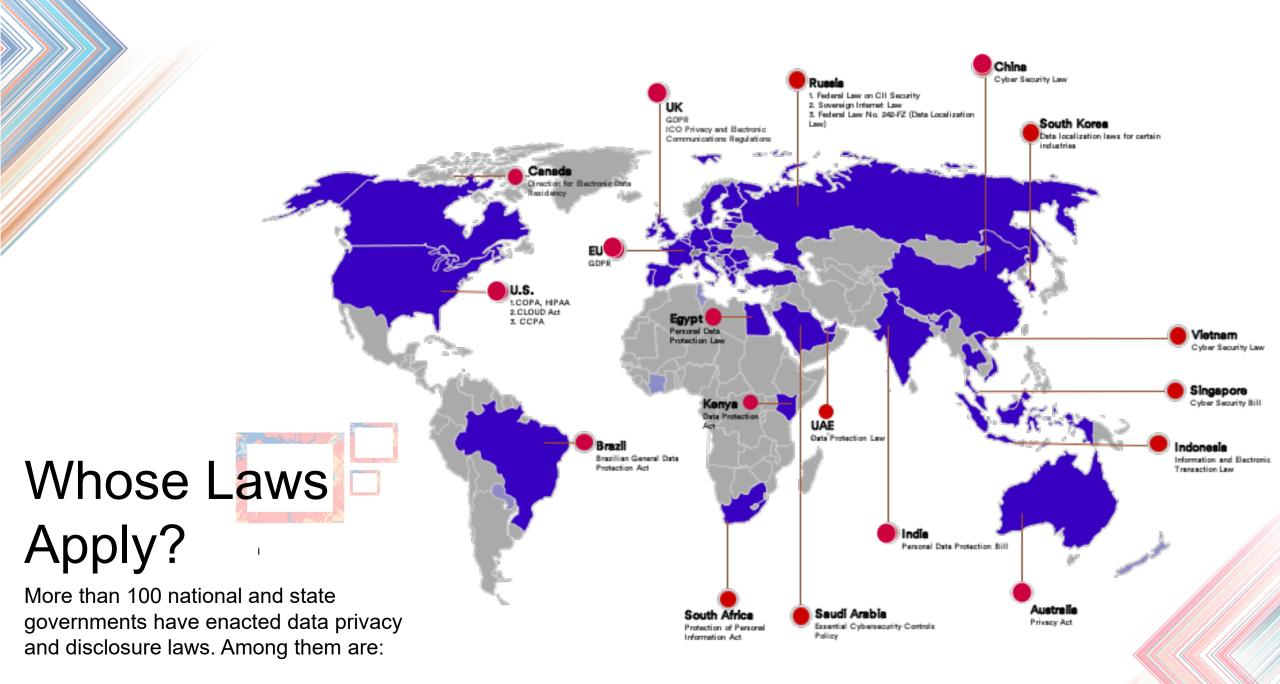
Global Data Flows \bigcirc

160k

Data Breach Notifications Reported 85%

Enterprises are Leveraging Multi-cloud or Hybrid Environments

Data Sovereignty & Data Residency Basics



Data Sovereignty

What is Data Sovereignty:

• Data sovereignty is the concept that data is used and kept per the laws and regulations of the country or jurisdiction in which it is situated.

- Examples of data sovereignty laws include:
 - Canadian Consumer Privacy Protection Act (CCPPA)
 - General Data Protection Regulation (GDPR)
 - Australian Privacy Principles (APP)

Importance of Data Sovereignty

- Data sovereignty is essential for businesses storing data in the cloud to observe the laws and regulations of the country or jurisdiction.
- Implementing data protection measures is a key aspect of ensuring data sovereignty. This includes:
 - Encryption
 - Access controls
 - Monitoring

Data Residency

What is Data Residency:

• Data residency refers to where data is stored. This could be a physical or virtual location.

- Unlike data sovereignty, data residency is primarily concerned with the geographical location of the data itself.
- Data residency involves the practice of data mapping, which helps customers understand:
 - What data they possess
 - Where it is located
 - The relevant data residency policies for each location

Importance of Data Residency

 Data residency is essential for adhering to data protection regulations, bolstering security, and providing access to data.

Data Localization

What is Data Localization:

- Data Localization refers to the requirement that data generated within a country's borders must be stored and processed within that same country.
 - While data localization dictates where data must be stored, data residency simply indicates its current location.
 - Some countries want to maintain control over data generated by their citizens.

Importance of Data Localization

- The primary goal of data localization is to control data flow and safeguard it according to the local laws and standards.
 - By keeping data within a specific jurisdiction, some governments believe it's easier to secure and prevent unauthorized access.

Coming Together

- Data sovereignty sets the overarching principles
- Data residency defines the location based on those principles
- Data localization enforces stricter control within a specific area

Together, they ensure that data is controlled, stored, and processed in compliance with local regulations and protecting it from unauthorized access.

The Why

The Where

The How

Data Sovereignty

Data Residency

Data Localization

Why Does All This Matter?



Growing Importance of Data

- Exponential growth in data crossing boarders

Rise of Global Data Flows

- Businesses operate internationally, collecting and processing data from users worldwide



Heightened Privacy Concerns

- Data breaches have raised public awareness about how personal information is collected and used.
- Data laws and regulations like GDPR, CCPA, and regional variances



Geopolitical Tensions

- Tensions between countries can lead to concerns about data security and government access



୍ଚ୍ଚ

Impact on Businesses

- Organizations must comply with data residency and localization laws to avoid hefty fines and legal repercussions

Security Risks

- Knowing the data residency location helps identify who is responsible for data security in case of a breach.

Artificial Intelligence (AI) & Data Sovereignty

Al's Reliance on Data:

- The quality and quantity of data directly impact the effectiveness and accuracy of AI models
- Data sovereignty can influence the type and quality of data available for AI development.

Security Concerns with AI:

- Al systems can be vulnerable to manipulation or misuse
- Reduce the risk of unauthorized access by foreign actors with data localization

Algorithmic Bias:

- AI models trained on biased data can perpetuate those biases in their outputs
- Data sovereignty can provide some control over the data used for AI development

National AI Strategies:

- Many countries are developing national AI strategies that prioritize domestic AI development

Example:

- China has strict data residency laws and is heavily invested in domestic AI development.

Meeting Data Sovereignty & Data Residency Demands

Esri Meeting Data Sovereignty & Data Residency Demands

Offering Flexible Deployment Options

- EU and Asia Pacific regions
- Store your data in your preferred region

Transparency and Compliance

- ArcGIS Trust center information and documentation
- Product Supplement
- Compliance with relevant data privacy regulations (GDPR, CCPA)

Security Measures

- Encryption of data at rest and in transit, access controls, data retention, and regular security audits

Legal Framework

- DPAs and SCCs provide the legal foundation for data processing and transfers
- EU-US Data Privacy Framework (EU-US DPF) certification

Technical Controls

- Customer-enabled technical measures (Pseudonymization)
- ArcGIS Enterprise Hardening Guide

More info in the ArcGIS Trust Center: https://trust.arcgis.com/en/privacy/gdpr.htm

What Customers Can Do

Data Management

- Data mapping and classification of your data to understand the types of data
- Maintain clear records of data storage locations

Compliance with Industry-Specific Regulations

- Determine what risks exist to your data
- Research what laws and regulations apply and monitor regulatory changes

Ensure Appropriate Data Storage Locations

- Utilize Esri's regional data centers to store data within the required geographic boundaries
- When setting up services like ArcGIS Online, specify the preferred data storage location
- Engage with Esri's professional services for customized advice and solutions tailored to specific regulatory needs.

Implement Data Governance Policies

- Develop and enforce internal data governance policies that align with local regulations.
- Conduct regular audits to ensure ongoing compliance with data sovereignty and residency laws.

Security

• Implement strict access controls and authentication measures to safeguard data and ensure it is only accessible to authorized personnel.

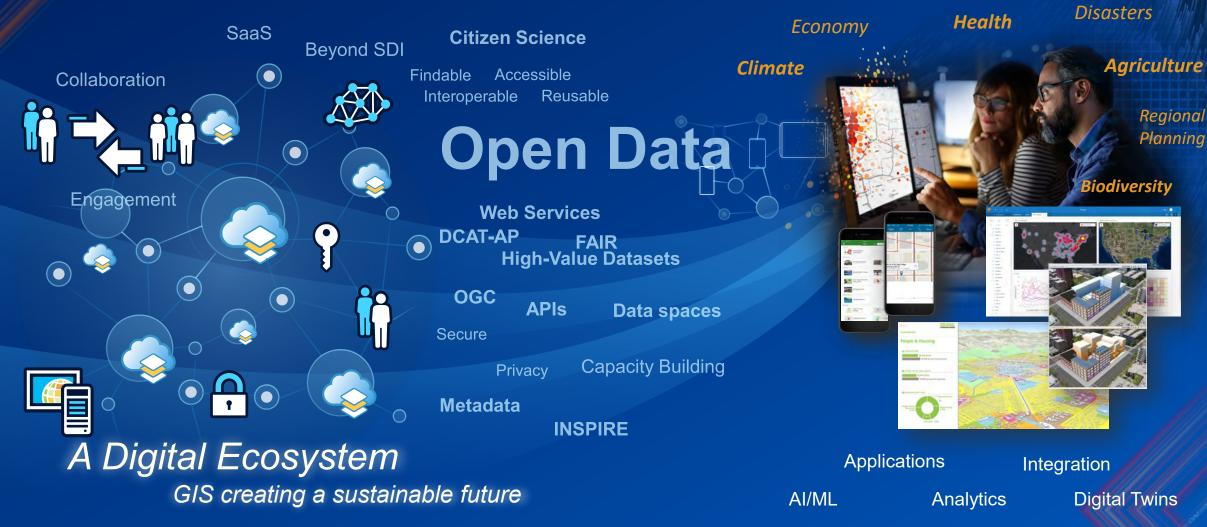
Business Activities

- Evaluate the nature of your business activities and the types of data you handle
- Consider industry-specific regulations that may impose additional requirements on data handling practices

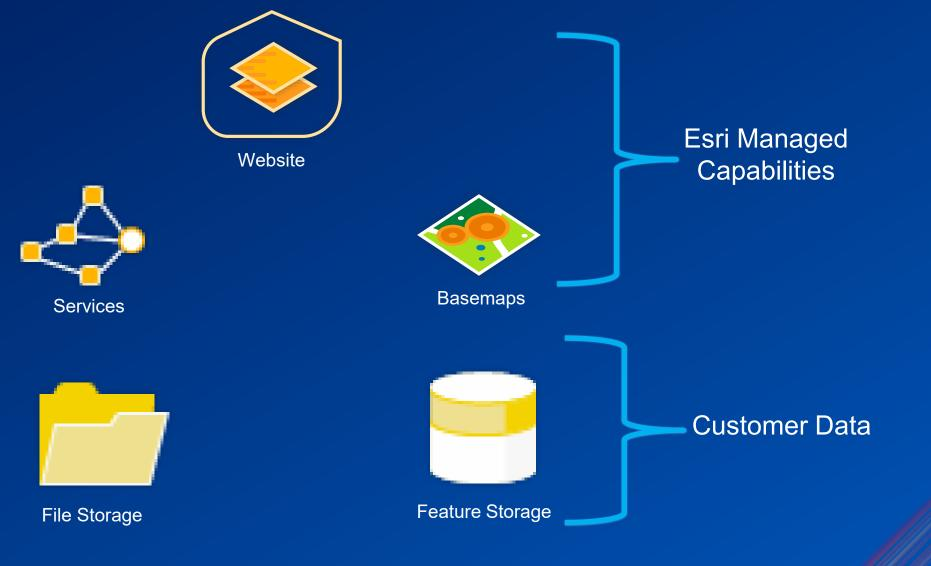
Geospatial Infrastructure & Esri

Integrated Geospatial Infrastructure Mobility Connecting organizations across borders, jurisdictions, **Green Infrastructure**

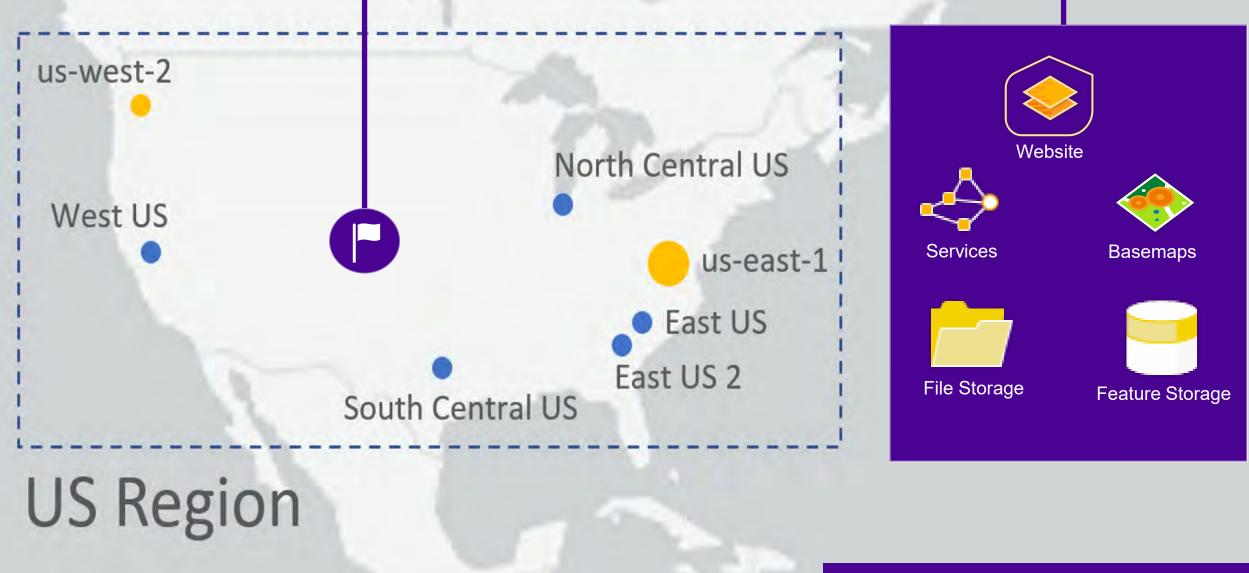
and sectors



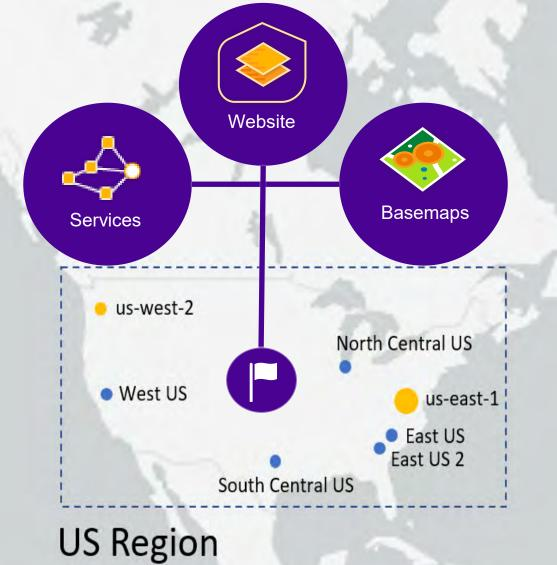
Infrastructure



All components located on United States soil for US customers

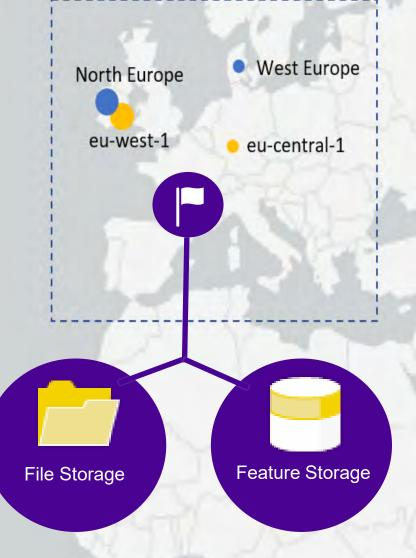


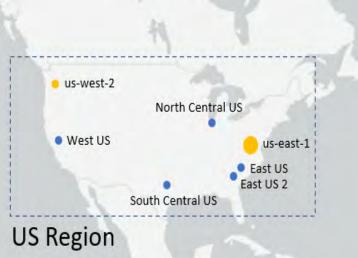
Datacenters Utilized by US Customers



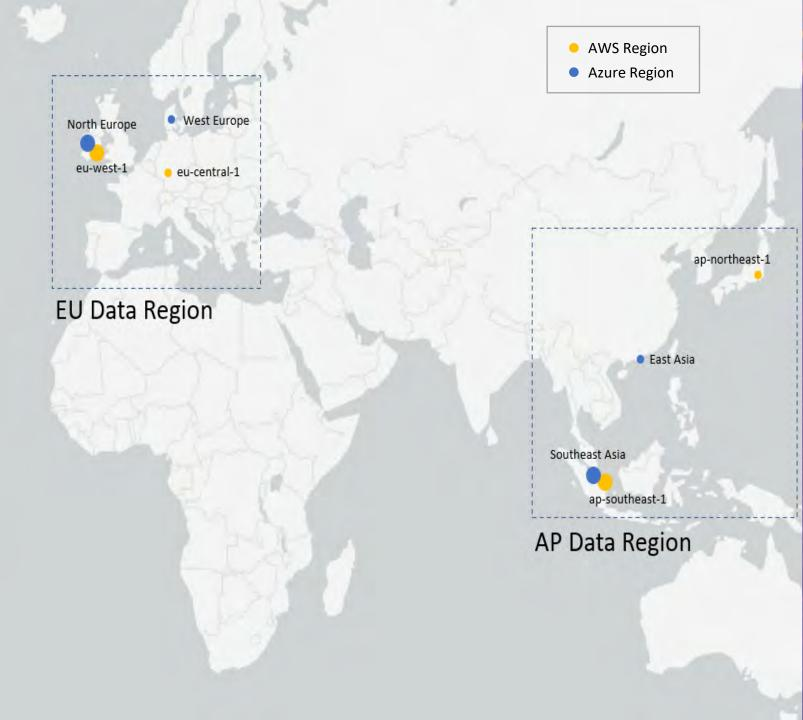
Datacenters Utilized by EU Customers

EU Data Region





Regional Locations



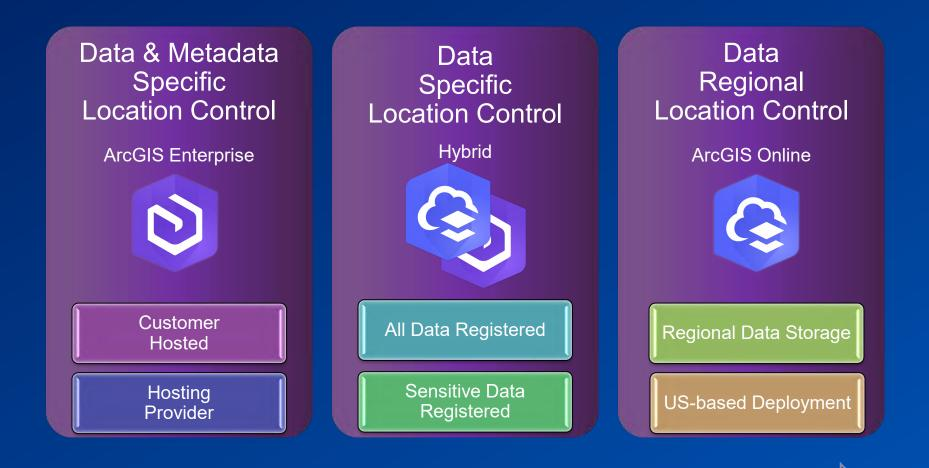
Global CDN Locations

100



ArcGIS Implementation Patterns

ArcGIS Implementation Patterns



Decreasing Level of Data Sovereignty Paranoia

Customer Specific Location Control

Counter to cloud first initiatives

Increasingly less common
Scalability / infrastructure management costs

• For organizations with extreme/stringent data sovereignty demands

ArcGIS Enterprise hosting provider options

- Esri Distributors
- Esri Business Partners
- Esri Managed Cloud Services



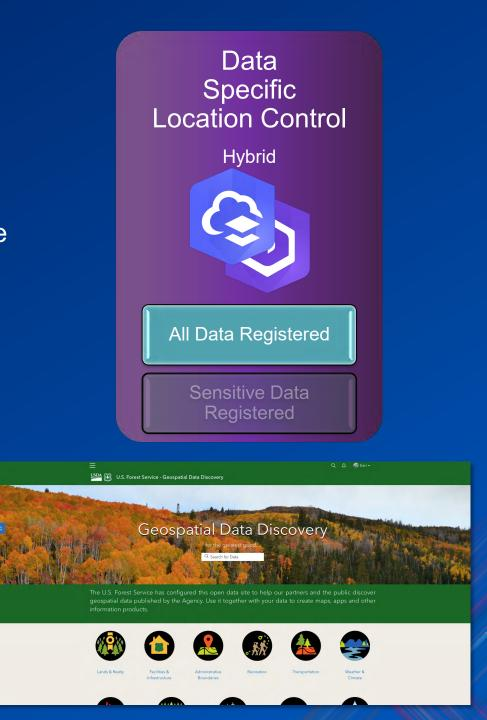
Esri Only Hosts Metadata Hybrid - Registered / Referenced

ArcGIS Enterprise hosts ALL data in locations you approve

• ArcGIS Online/Hub used as user discovery interface

 Data sources from ArcGIS Enterprise are registered with ArcGIS Online to facilitate Open Data

Your data is NOT stored within ArcGIS Online
Only service metadata stored



Esri Hosts Non-sensitive Data Hybrid – Sensitive Data Limited to Enterprise

Strikes balance

- Host sensitive datasets within your Enterprise
- Store other datasets within specific ArcGIS Online regions
- Most common deployment for SDI/Open Data demands
- Mitigation option in Esri's DPA Supplementary Measures





- Most cost-effective and typically strongest performance option
- Scalable and highest degree of discoverability
- Multiple data storage location options - EU / Asia PAC / US
- If you are a data manager with extraordinary concerns about - Public metadata stored in the US - Using global Content Distribution Network's (CDN) You may want to lean towards ArcGIS Enterprise - Otherwise, ArcGIS Online should be considered
 - nd the environment NM OSE Open Data Site S Datasets Open Data Site

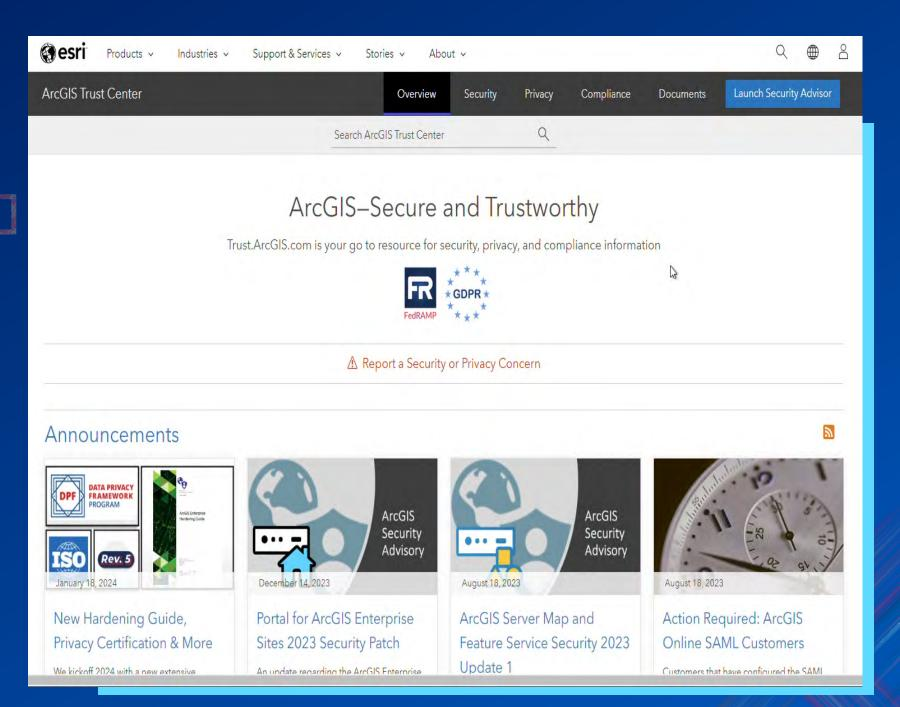




Resources & Compliance

ArcGIS Trust Center

https://Trust.ArcGIS.com



ArcGIS Security & Privacy Adviser

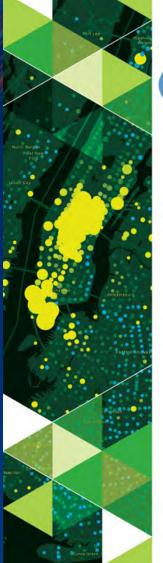
@esri	ArcGIS Security & Privacy Advisor	Access and Permissions				
	🕄 Sign-out					
Application Modules	CRITICAL: There are items that need your immediate attention.	✓ HTTPS Only Access				
Settings Advisor	h My Organization Settings 🗧 Rescan 😲 Help	✓ Prevent Anonymous Access				
Member Logs	I help	✓ Standardized SQL Queries				
Organization Logs	Access and Permissions					
Public Survey123 Check		✓ Modify Biography Information				
Publicly Shared Items	I help	Enable this setting to allow members to modify the biographical information and specify				
Public FS Edit Check	Sharing and Searching	who can see their profile.				
Feedback		This setting is disabled.				
Help	Password Policy	Organization members are not allowed to modify their profile information. By having this setting disabled, it prevents members from accidentally storing Private Information (PI) data in their profile.				

Simple Red, Yellow, Green dashboard Analyzes both ArcGIS Online AND ArcGIS Enterprise

Example of a privacy check to minimize PII

Demo of latest beta available @ the Open Location Security & Privacy kiosk

ArcGIS Technical Papers



An Esri Software Security and Privacy Technical Paper

January 2023

Version 3.2

ArcGIS[®] Location Sharing Privacy Best Practices

380 New York Street Redlands, California 92373-8100 usa 909 793 2853 info@esri.com esri.com

esri de esri

		ArcGIS Enterprise - 10.7.1 Base Depl				ArcGIS Online		
Topic	Recommended Option	Provided by	Default	Configurable		Provided by	Default	Config
'PS and E	ncryption	Esri			Tool	Esri		
	Sitewide HTTPS TLS L2 Only	Yes	Yes	Yes	Scan py	Yes	Yes	Y
	Enforce HTTPS via HSTS	Yes	No	<u>Y65</u>		Yes*	Yes	1
	Configure Preferred Encryption Algorithms	Yes	Yes	Yes		Yes	Yes	N
	Website endpoint CA Certificates	No	No	Yes		Yes	Yes	N
	SAML IDP CA Certificates	No	No	Yes		No	No	Y
	Enforce data storage encryption	No	No	Yes		Yes	Yes	N
	Remove self signed certs		No	Yes	Scan.py	Yes	Yes	N
P Header	Config							
	X-Content-Type-Options: NOSNIFF		Yes	Yes		Yes	Yes	N
	X-XSS-Protection	Yes	Yes	No		No	No	N
	X-Frame-Options	Yes	Yes*	No		Yes	Yes	N
rfaces								
	Disable Services Directory	Yes	No	765		No	No	N
	Disable Portal Directory	Yes	No	765	Scan.pv	Yes	Yes	N
	Limit access to Admin Resources via Web Adaptor	Yes	No	Yes		No	No	N
	Understand Dynamic Workspace usage	Yes	Yes	Yes		No	No	N
	Secure System Services	Yes	Yes	Yes		Yes	Yes	N
ndardized								
	Enforce Standardized Queries	Yes	Yes	Yes		Yes	Yes	Y
	Filter Web Content Inabled	Yes	Yes	Yes		Yes	Yes	N
henticati	on and Authorization	1.95						
	Utilize Enterprise Logins via SAML instead of Built-in	No	No	Yes		No	No	
	Block members joining org with social network credentials	No	No	No		Yes	No	Y
	Define a password Complexity Policy	Yes	Yes	Yes		Yes	Yes	Y
	Use Enterprise user store with account lockout policy	Yes	Yes	765		Yes	Tes	7
	Configure a shorter token Expiration Period	Yes	Yes	Yes		Yes	Yes	Y
	Configure Multi-factor Authentication	No	No	Yes		Yes	No	The second se
	Disallow user account self-creation	Yes	Yes	Yes	Scanley	Yes	Yes	Y
	Define Custom Roles	Yes	No	Yes	and the state	Yes	No	Y
	Disable Anonymous Access	Yes	No	Yes		Yes	No	ž
	Configure role based access control	Yes	Yes	Yes		Yes	Yes	Y
	Disallow token generation via GET	Yes	Yes	Yes	Scan.ov	Yes	Yes	N
h Tior Ter	hnologies	163	164	The a	acentary	That is a second se	164	
	Use a WAF/Web Filter	No	No	Yes		Yes	Yes	N
	Utilize load balancer instead of Web Adaptor	No	No	Yes		Yes	Yes	N
								N
	Web Adaptor utilized for IWA only inside organization	Yes	Yes	Yes		No	No	
	Remove Technology identifiers and banners	Yes		140		Yes	Yes	N
	Use Data Loss Prevention (DLP)	No	No	Yes				
	Define Allowed NIME types	No	No	Yes		No	No	N
a Owners	hip & Privacy					Mar.		
	Prevent users from sharing publicly	Yes	Yes	Yes		Yes	Yes	1
	Disallow biography edits and visibile profiles	Yes	Yes	Yes		Yes	Yes	1
	Limit search to your organization only	Yes	Yes	Yes		Yes	No	ž
	Remove social media links in item details/group pages	Yes	Yes	Yes		Yes	Yes	Y
	Do not allow members of other organizations to sign in	No	No	No		Yes	No	Y
	Define specific allowed Portals for Access	Yes	No	Yes		Yes	No	Y
	Validate Distributed Collaborations	Yes	No	Yes		Yes	No	Y
	Disable Esri User Experience Improvement Program (EUEI)	No	No	No		Yes	No	T)
	Identify Authoritative Content	No	No	No		Yes	No	Y
	Configure Access Notice	Yes	No	Yes		Yes	No	10
ver Trust	Relationships							
	Define trusted servers	Yes	No	765		Yes	No	TI.
	Define allowed proxy hosts	Yes	No	205	Scan.py	Yes	No	N
	Define Cross Origin Policy	Yes	No	265		Yes	No	ž
ring Best	Practices							
	Create and document content review policy	No	No	Yes		No	No	Y
	Create and document sharing review policy	No	No	Yes		No	No	Y
	Validate need for editable layers	Yes	No	Yes		Yes	No	Y



ArcGIS Enterprise Hardening Guide

Click here to download latest guide from the ArcGIS Trust Center

380 New York Street Redlands, California 92373-8100 usa 909 793 2853 info@esri.com esri.com



Compliance

ArcGIS Online FedRAMP Boundary

- Running @ FedRAMP Moderate since 2023
- FedRAMP to ISO27k mapping in Trust Center
- Covers US-based operations/systems

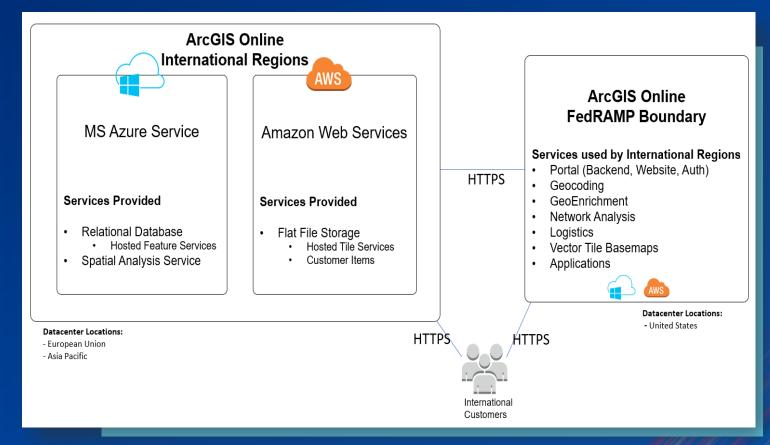
ArcGIS Online and ArcGIS Location Platform Regions

- Today

- Security assurance of underlying providers
- Microsoft Azure and Amazon Web Services

- Mid-2025

- ISO 27k EU Region compliance
- Future Additional Regions





Conclusion

- Esri Actions Taken
 - DPA supplementary measures and contractual clauses
 - EU-US Data Privacy Framework Certification
 - Data protection strategies
 - EU & Asia Pacific region data storage

Customer Deployment Options

- Enterprise Data & *Metadata* Specific Location Control
- Hybrid Data Specific Location Control
- Online Data *Regional* Location Control

Guidance Available

- ArcGIS Trust Center
- ArcGIS Security & Privacy Adviser
- ArcGIS Enterprise Hardening Guide



Copyright © 2024 Esri. All rights reserved.